

## 'Do Not Trespass'

Land Confiscations by Armed Actors in Southeast Myanmar

March 2019



#### Introduction

"Whenever I go to my plantation, I see a sign erected by the Tatmadaw that says 'Military land, do not trespass!", a victim of land confiscation explains. "This makes me inconsolable. I live in fear that the Tatmadaw will permanently confiscate my land. All of our work will be in vain. Our lives will be shattered because we depend on our plantation for our livelihood."

Long-standing conflicts have resulted in decades of widespread human rights abuses and land confiscations in Myanmar's ethnic border areas. Both the Tatmadaw and Ethnic Armed Groups are responsible for confiscating land. In a country where 70% of the population is dependent on agriculture, land confiscations have serious, long-term consequences on the lives and livelihoods of ethnic communities. The total number of acres that were confiscated by armed actors and private companies in recent decades is unknown, but estimates are in the millions. In 2016, the Upper House's Farmers Affairs Committee put the number at over 2 million acres of land. Estimates for military land confiscations are difficult to obtain because victims often fear retaliation by perpetrators for reporting the confiscations.

With the signing of the Nationwide Ceasefire Agreement in 2015 and the relative stabilisation of several conflict zones, rural communities assumed that land previously confiscated by armed actors would be returned to them. This expectation has not been met. When the National League for Democracy took office in March 2016, it created the 'Central Reinvestigation Committee for Confiscated Farmlands and Other Lands', and declared that it would solve all land confiscation cases within six months. Although the body claims to have settled thousands of claims, thousands more remain unresolved.<sup>3</sup> In July 2018, Tatmadaw Colonel Zaw Min stated, "the military has been returning many acres of land – as much as it can." Yet thousands of subsistence farmers continue to face livelihood challenges, and hundreds of communities still live in fear due to the close proximity of armed actors to their villages.

The restitution of land by armed actors to farmers is an essential step to the realisation of peace, justice and reconciliation of Myanmar. Yet, instead of taking steps to strengthen land tenure rights in ethnic minority areas, the Myanmar Parliament has recently passed amendments to the Vacant, Fallow, and Virgin Lands Management Law that could strip millions of customary farmers of their lands.

This News Bulletin explores the dynamics of military land confiscations in Southeast Myanmar. It first focuses on analysing the legal framework around land rights, to assess the extent to which it prevents or facilitates land confiscation by armed

<sup>&</sup>lt;sup>1</sup> Voice of America (July 2018), "Myanmar Legacy of Land Confiscations by Military Persists".

<sup>&</sup>lt;sup>2</sup> Human Rights Watch (July 2018), "<u>Nothing for Our Land' – Impact of Land Confiscation on Farmers in Myanmar</u>".

<sup>&</sup>lt;sup>3</sup> Human Rights Watch (July 2018), "<u>Nothing for Our Land' – Impact of Land Confiscation on Farmers in Myanmar</u>".

<sup>&</sup>lt;sup>4</sup> Radio Free Asia (July 2018), "<u>Unused Land Seized From Farmers Has Been Returned, Myanmar Military Says</u>".

actors. The second part analyses the characteristics of land confiscation on the basis of 26 cases documented by KHRG, with a particular emphasis on the corresponding human rights violations and the negative impacts on affected communities and displaced persons. Finally, the report highlights four case studies in order to raise the voices of victims and highlight the devastating and multiple effects of land confiscation on ethnic communities.

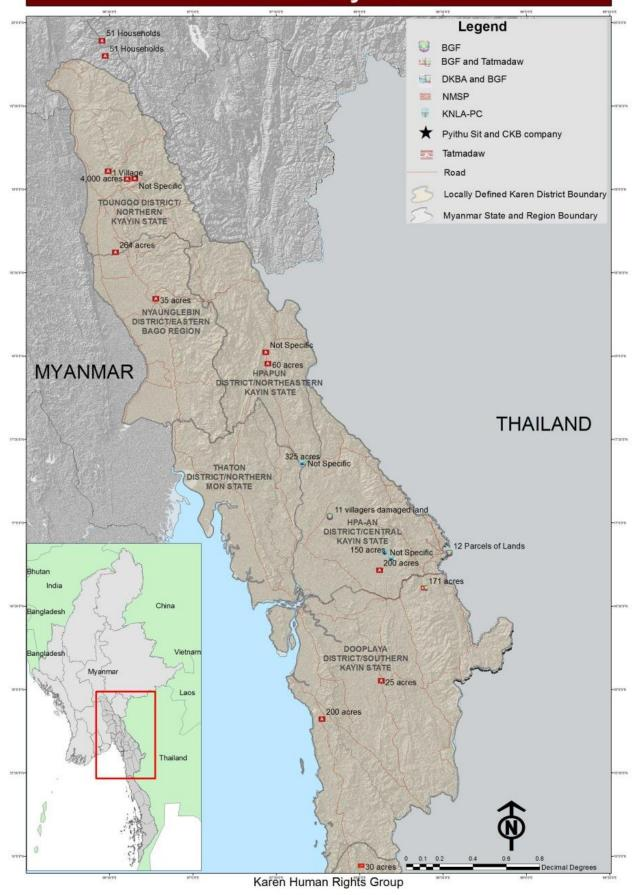
#### Methodology

In this report, the Karen Human Rights Group defines military land confiscation as an instance where an armed group has seized land that was traditionally used by a community or a community member, regardless of whether that user has a land title. This broad definition takes into account the predominance of customary land tenure in Southeast Myanmar and acknowledges the long-term impacts of land confiscation by armed actors on civilian populations. KHRG has also received many reports of land confiscated by individual soldiers and chooses to define these as military land confiscations as well because victims are likely to be intimidated by these actors.

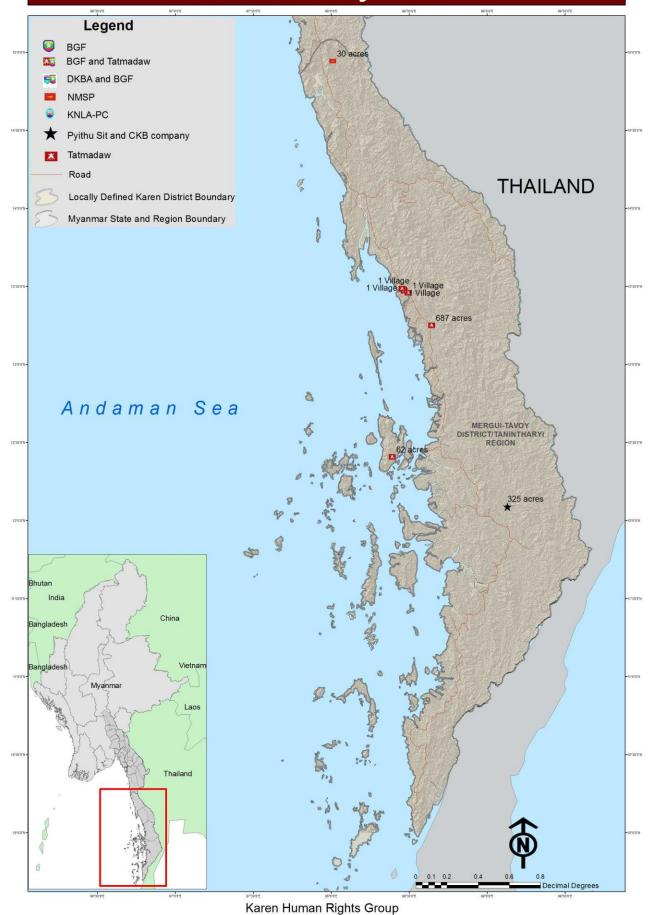
KHRG trains local community members to document human rights conditions in Southeast Myanmar. In 2017 and 2018, KHRG received 91 reports of military land confiscations in this region. This News Bulletin is based on analysis of these reports, which provide information on 26 different cases of land confiscations by armed actors.

Although these cases occurred throughout Southeast Myanmar, they are by no means a complete overview of land confiscations by armed actors in the region. Included in the reports received, and therefore included in this report, are both longstanding and new cases: the oldest one dates back to 1954 and the most recent to 2018. This range is explained by the fact that many civilians were afraid of reporting land confiscations by armed actors until the relative stabilisation of the conflict in the Southeast that occurred with the signing of the NCA.

# Land Confiscations by Armed Actors in Southeast Myanmar



# Land Confiscations by Armed Actors in Southeast Myanmar



#### **Legal Background**

Land governance in Myanmar is regulated by a complex framework of over 70 laws, some dating back to the British colonial era. Article 37 of the 2008 Constitution states that the Union is the ultimate owner of all lands and natural resources. It also states that the Union shall "permit citizens right of private property" in accordance with the law. Land in the country is therefore not available for permanent private ownership, but the State can grant permissions to occupy and use lands.

The 1894 Land Acquisition Act enables citizens to acquire land deeds in the form of a land grant. However, the LAA enables the government to reclassify and reassign land for "public purpose", a loosely defined term. In practice, this framework enables the Tatmadaw, which still controls the ministries of Defence, Home Affairs and Border, to engage in land confiscation with total impunity.

Amendments to the LAA are currently being considered by the Parliament to bring it up to international standards. However, the Myanmar Centre for Responsible Business has recommended that the government pause further consideration of a new LAA until it has discussed and adopted a land rights law that recognises and protects customary land tenure,<sup>5</sup> which remains important in Southeast Myanmar.

#### No country for customary land tenure

In March 2012, the Thein Sein government adopted two land laws that, according to the Transnational Institute, "set the legal framework for large-scale land grabs." The Farmland Law and the Vacant, Fallow and Virgin Lands Management Law respectively prevent the registration of customary lands and enable the government to reassign any land that is being used or occupied without having been formally registered. They have exacerbated existing land-related problems in Southeast Myanmar by causing more land tenure insecurity; and they have paved the way for more confiscation of customary land, notably by armed actors, by legitimising their actions.

Section 9 of the 2015 Nationwide Ceasefire Agreement states that the Tatmadaw and Ethnic Armed Organisations shall avoid forcible confiscation and transfer of land from local populations. They must also avoid forcibly taking property, labour or services from civilians. However, three of the land confiscation cases documented by KHRG were perpetrated by the Tatmadaw or its affiliated Border Guard Forces after the signing of the NCA, highlighting that it remains an ongoing problem.

#### The need for a comprehensive National Land Law

In January 2016, the Thein Sein government adopted a non-binding National Land Use Policy, which was drafted in cooperation with local and foreign experts. The

<sup>5</sup> Myanmar Centre for Responsible Business (August 2018), "<u>MCRB's comments to Parliament on the Draft Land Acquisition Act</u>".

<sup>&</sup>lt;sup>6</sup> Transnational Institute (December 2013), "<u>A Declaration of War on Us": The 2018 VFV Law Amendment and its Impact on Ethnic Nationalities</u>".

NLUP is regarded as one of the most socially progressive policies in Myanmar. Its main objectives include recognising and protecting customary land tenure rights and procedures of ethnic nationalities, developing and implementing fair procedures relating to land restitution, and the development of a National Land Law (NLL). The NLUP states that customary land tenure systems shall be recognised by the future NLL (section 64), which shall also contain provisions on the reclassification, formal recognition and registration of customary land use rights relating to rotating and shifting cultivation that exists in farmland, forestland, vacant, fallow or virgin land (section 70). Section 74 also states that adequate land use and housing rights shall be systematically provided to ethnic national who lost their land resources due to land confiscation, in accordance with international best practices and human rights standards.

However, progress on the implementation of the NLUP and the enactment of the NLL has stalled. The National Land Use Council (NLUC), which was established by the NLUP to coordinate the drafting of the NLL, only held its first coordination meeting in April 2018, more than two years after the adoption of the NLUP.<sup>8</sup> The Union Attorney General's Office said that it had already prepared a draft NLL, but its content has not been disclosed as of November 2018, and the drafting process did not involve consultations with civil society actors.<sup>9</sup> In October 2018, Second Vice President and Chair of the NLUC U Henry Van Thio stressed the need to implement the objectives of the NLUP through the adoption of the NLL.<sup>10</sup>

In order to fully protect the land rights of indigenous people, it is of paramount importance that the government takes the necessary measures, in cooperation with relevant civil society organisations, to speed up the drafting and subsequent enactment of an NLL that is consistent with the provisions of the NLUP. In particular, the future NLL should put a strong emphasis on the creation and subsequent implementation of procedures to ensure that victims of military land confiscation get their lands back. As things currently stand, such a law would be the first to legally protect the customary land use rights of ethnic communities.

\_

<sup>&</sup>lt;sup>7</sup> Frontier Myanmar (November 2018), "Bringing the land use policy to life".

<sup>&</sup>lt;sup>8</sup> The Republic of the Union of Myanmar – Ministry of Information (October 2018), "National Land Use Council holds 2nd coordination meeting".

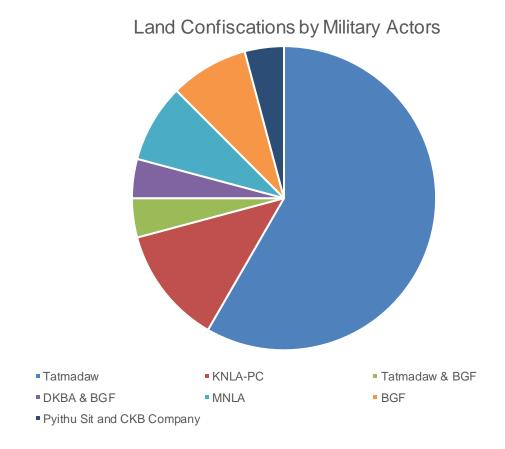
<sup>9</sup> The Republic of the Union of Myanmar – Ministry of Information (October 2018), "National Land Use

The Republic of the Union of Myanmar – Ministry of Information (October 2018), "National Land Use Council holds 2nd coordination meeting".

<sup>&</sup>lt;sup>10</sup> Mvanmar Times (October 2018), "Vice president says country needs National Land Law".

## The Dynamics of Military Land Confiscations in Southeast Myanmar

In Southeast Myanmar, the following armed actors are responsible for land confiscations: the Tatmadaw, Border Guard Force (BGF), the Karen National Liberation Army – Peace Council (KNLA-PC), the Democratic Karen Buddhist Army (DKBA splinter), as well as the Mon National Liberation Army (MNLA). In certain cases, Tatmadaw soldiers were also accompanied by members of *Pyithu Sit*, a type of local level militia.<sup>11</sup> The majority of these armed actors are signatories of the NCA.



#### Land Confiscations: A Catalyst for Human Rights Abuses

In roughly half of the land confiscation cases reported to KHRG, the affected people described human rights abuses connected to the incident. Common human rights abuses included forced displacement, property damage, intimidation and threats to put pressure on communities to abandon their land, and forced labour (particularly in cases involving the KNLA-PC).

The Tatmadaw's policy of 'self-reliance' incentivises local battalions to support themselves through the forcible extraction of resources from civilian populations.

\_

<sup>&</sup>lt;sup>11</sup> Pyithu sit translates to 'people's militia'. In some parts of Southeast Myanmar, local civilians are conscripted to serve in village or town militia groups.

This includes the confiscation of community lands to create plantations for Tatmadaw soldiers. In 2010, local people in Ta Kon Taing village (Hpapun District) reported to the NLD government that the Tatmadaw had forcefully confiscated more than ten acres of their lands to develop a large-scale rice plantation. An affected villager explained how the Tatmadaw used threats to seize land from the local community:

"When the land was first confiscated, the Tatmadaw declared that it would be seized whether or not the landowner allowed it." 12

In a case from Nyaunglebin District, Tatmadaw soldiers confiscated 264 acres of community land in 1954 as a way to earn income by leasing the land to local businessmen. Seven decades later, Tatmadaw soldiers continue to intimidate and threaten the local community. A local farmer recently reported to KHRG:

"The Tatmadaw does not want to give the land back to the villagers. They do not allow the people who were displaced by the land confiscation to return to their village. They argue that this is their land. They warned local people that they could burn down the villagers' houses and demolish the pagodas built by the community anytime."

Some landowners are threatened by soldiers and forced to give up their lands or sell it at unfair prices, such as the case of a farmer in Tavoy Hkee area, Mergui-Tavoy District who was threatened by Mon National Liberation Army (MNLA) soldiers. In 2008, the MNLA forcefully confiscated 30 acres of lands belonging to a local farmer. He continued to go to his plantation because he did not want to give up his lands. Then, six soldiers from the MNLA approached him with weapons and forced him to leave. Finally, he was forced to sell his land to the MNLA for minimal compensation.<sup>14</sup>

A woman affected by large-scale land confiscation of the Tatmadaw in Pyinmana Township described how she was intimidated and forced to flee:

"On March 17th 2017, Tatmadaw soldiers came to stick posters on our house that said that we are intruders. On March 19th 2017, the Battalion Commander held a meeting with us. We were informed that the land that we live on had in fact been confiscated by the Tatmadaw in 2010. Then, they fenced our land and forced us to leave. We were asked to vacate our land by the end of April 30th 2017." <sup>15</sup>

#### **Sham Consultation Meetings**

In rare cases where armed actors have had consultation meetings with the local community, the meetings were coercive by nature. In Shwe Ko Ko, BGF soldiers are intimidating local people to hand over their land for inadequate compensation. This is connected to the Chinatown project, a resort area being developed next to the Moei

<sup>&</sup>lt;sup>12</sup> Karen Human Rights Group (August 2018), "<u>Hpapun Interview: Saw Bb---, December 2017</u>".

<sup>&</sup>lt;sup>13</sup> This information was taken from an unpublished report received by KHRG.

<sup>&</sup>lt;sup>14</sup> This information was taken from an unpublished report received by KHRG.

<sup>&</sup>lt;sup>15</sup> Karen Human Rights Group (November 2017), "Nay Pyi Taw Interview: Daw A---, February 2017".

River which separates Myanmar from Thailand.<sup>16</sup> The main investor, the Chinese state-owned company Jilin Yatai Group, has signed an agreement with BGF officials to build luxury housing, hotels, shopping centres and several casinos in this area.<sup>17</sup>

A local farmer reported to KHRG that he felt that he could not negotiate fair compensation for his land with BGF soldiers:

"The BGF asked the landowners who were at the consultation meeting: 'Do you agree to be compensated 50,000 baht (USD \$1,598) per acre of land?' At the time, no one dared to answer them. How can we agree with the compensation they offered us? We can build four houses on an acre of land. You would not agree with that amount of compensation, would you? We would have considered compensation if they had offered 150.000 baht (USD \$4.795) per acre. But, it does not work like that. They said that landowners will be paid 50,000 baht per acre. We did not dare to argue with them, so we relinquished our lands." 18





In Shwe Ko Ko Town, the China Town construction project is moving forward. Local farmers were coerced to sell their lands below market value because of pressure by local BGF soldiers. [Photos: KHRG]

#### **Absence of Fair Compensation**

Affected communities only received some form of monetary compensation in 2 of the 26 cases of military land confiscations reported to KHRG. Fair monetary compensation, equivalent to the market value of the land and the loss of income sustained by a household, was not provided in a single of those cases.

In a case affecting farmers close to Nay Pyi Daw Union Territory, the Tatmadaw confiscated the agricultural lands of an entire village tract. Households in more than eight villages were affected. Instead of providing compensation for the loss of agricultural lands, the main source of food and income of this community, the Myanmar government built poor quality housing, which was entirely inadequate for people to live in.

<sup>17</sup> Karen Human Rights Group (May 2018), "Hpa-an Interview: Mann F---, March 2018".

10

<sup>&</sup>lt;sup>16</sup> Frontier Myanmar (November 2018), "Bringing the land use policy to life".

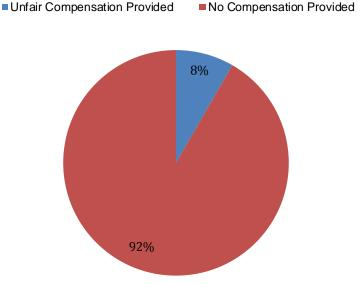
<sup>&</sup>lt;sup>18</sup> Karen Human Rights Group (May 2018), "Hpa-an Interview: Mann F---, March 2018".

A local woman affected by the land confiscation described the situation:

"The Tatmadaw confiscated all of the lands belonging to local people in Sin Thaw Kyauk Than Pen village tract. They wanted to build military offices. They relocated local households to another area. The Myanmar government built small houses for affected farmers to live in, but these did not have a roof. Think about it. How can people live in a house without a roof that would block the sun or the rain? On top of that, they did not pay any compensation to the affected villagers. They just built a small house for each family." 19

Providing low-quality, unfinished housing to households affected by land confiscations does not mitigate the negative effects of the loss of agricultural lands. In addition of depriving the residents of eight villages of their main source of income, the Tatmadaw took this opportunity as a money-making venture, asking local households to rent the land that had been confiscated from them for 40,000 kyat (USD \$26.5) per acre.<sup>20</sup> This case is just one instance of a larger trend.

### Fair compensation was not provided in a single case of military land confiscation



#### Long-term impacts on local communities

For decades, armed actors have seized land without any regard for the livelihoods of local populations. In 1954, when the Tatmadaw confiscated 264 acres of community land in Kyaukkyi Township, Nyaunglebin District, they displaced 50 households. This had a profound effect on the lives of local farmers and their children, as it deprived them of their main source of food and income. Nearly six decades later, this

11

Karen Human Rights Group (November 2017), "Nay Pyi Taw Interview: Daw A---, February 2017".
 Karen Human Rights Group (November 2017), "Nay Pyi Taw Interview: Daw A---, February 2017".

community was finally allowed to return to their village.21 A villager described the profound impact of this land confiscation case on his community:

"Because of unstable life and repeated displacement, many of our children had to stop attending school. Our villages were attacked and our houses were burnt down. Our livelihoods deteriorated because we had to leave our farms. We also faced health issues while we were displaced. I feel like we faced all the problems that exist in the world." 22

In another case documented by KHRG, the Tatmadaw confiscated 25 acres of land in Kya In village to use them for target practice. The victim explained how this negatively affected the livelihood of his family:

"I have three children. Because my land was confiscated, I sell food and other items such as cigarettes to earn money. I do my best to overcome livelihoods challenges. We can only afford to eat well with the support of my daughter who is working in Bangkok."23

The types of lands confiscated mostly include plantations, paddy fields, lands that people have built their houses on, community forest land, and fallow land. Losing the land with one's house means almost inevitable displacement. Losing agriculture lands means an inevitable loss of livelihoods, loss of incomes and loss of investment in cash crops. Losing community forest lands can result in environmental problems, which can affect the livelihoods of local people.

In some cases, the perpetrators used confiscated lands for military purposes, which led to inevitable security concerns for the local community, as put forward in Case Study 1 (below).

Military land confiscations are also a barrier to refugee return in two ways. They violate the Pinheiro Principles,24 which state that displaced persons have the right to return to their homes and their lands. They also fuel a climate of fear, discouraging displaced persons from returning to their villages of origin because of the presence of armed actors.

This information was taken from an unpublished report received by KHRG.

<sup>&</sup>lt;sup>21</sup> This information was taken from an unpublished report received by KHRG.

<sup>&</sup>lt;sup>22</sup> This information was taken from an unpublished report received by KHRG.

<sup>&</sup>lt;sup>24</sup> For more information, see UN Economic and Social Council (2005), "Principles on housing and property restitution for refugees and displaced persons".

## The Impacts of Military Land Confiscations: A Closer Look

Case Study 1 – Plantations as targets: the use of community land for military training in Toungoo District

Year: 1999

Location: Shauk Pin Chaung village tract, Htantabin Township,

**Toungoo District** 

Perpetrator: Tatmadaw battalions under MOC #13 and the Bu Yin


Naung army camp

Land confiscated: 4,000 acres
People affected (est): All
households in 7 villages
Consequences: Loss of
livelihoods, damage to crops,
threats to the safety of civilians,
displacement, lack of

Since 1999, Tatmadaw battalions from the Bu Yin Naung military training camp #7 and Military Operations Command #13 confiscated more than 4,000 acres of community plantations from seven villages in Shouk Pin Chaung village tract.

All of the households in Ywa Thit Gyi, Kyun Kon, Nan Tha Kon, Ngwe Toung Gyi, Ywa Kyi and Kyweh Hpyu Toung villages were affected. The lands that dozens of families relied on for their livelihoods are now being used as a military training ground for firing practice.

Local farmers can no longer access the rubber plantations that they relied upon for their income. Most of the households affected by this land confiscation have adopted a pattern of cyclical displacement: living in their original village during a part of the year, and fleeing into the forest when Tatmadaw soldiers are present in the Bu Yin Naung military training camp. Many households lack other options to secure their livelihoods and continue to cultivate land that the Tatmadaw has confiscated despite the obvious security risks.





The Tatmadaw confiscated 4,000 acres of agricultural lands belonging to the local community in Shouk Pin Chaung village tract. The photo on the left shows the Ba Yin Naung military base. The photo on the right shows a sign erected by the Tatmadaw to bar local people from accessing confiscated lands. [Photos: KHRG]

A community member described to KHRG how the Tatmadaw soldiers threatened local farmers: "This land belongs to the local communities. The Tatmadaw trespassed onto our property and confiscated our lands. They are now benefitting from our agricultural lands. Tatmadaw warned villagers not to touch their rubber plantations. If they do not obey this order, the Tatmadaw will take action against them".25

The Tatmadaw holds a Company Commander training every three to four months at Bu Yin Naung Army Camp. These trainings endanger local communities because soldiers actively shoot heavy weapons into the plantations that farmers continue to depend upon and work on. The community member also reported that villagers are regularly threatened by the Tatmadaw: "Don't go to your plantations anymore. If you do, you will be injured during the training practice." A local woman pointed out to KHRG that civilian areas should not be used for target practice by armed actors: "Can you imagine how dangerous it is for local people to stay in this area during shooting practice? We have to flee every time that the Tatmadaw soldiers have training". Tatmadaw soldiers have already damaged many rubber trees belonging to local farmers, further exacerbating livelihood difficulties for this community. <sup>26</sup>

In March 2016, Major Kyaw Kyaw Lwin erected a signpost stating that the Ministry of Home Affairs had recognised the Tatmadaw as the legitimate owner of these lands. This has further decreased the confidence of local communities in the peace process and has dampened hopes of having their lands returned to them one day.

In October 2016, 300 local farmers organised a protest in front of the General District Administrator and Forestry Department offices in Toungoo town. They wanted the Tatmadaw to stop threatening local people with weapons, to stop damaging their crops, and for their plantations to be returned to their owners.27

"We want our land returned to us. We do not want any financial compensation, we just want our lands back to secure our livelihoods", said one local farmer. "Other villagers feel the same. We have suffered for over 20 years not having access to our land. Many people in our community had to leave our village to find work. Some have even gone to other countries. Some men work as mahouts<sup>28</sup> in the jungle. Women have left the village to work as domestic workers. Some people ended up working in Toungoo Town, Yangon city, or even Malaysia or Singapore countries". 29

<sup>&</sup>lt;sup>25</sup> Karen Human Rights Group (November 2017), "Nay Pyi Taw Interview: Daw A---, February 2017".

Karen Human Rights Group (January 2018), "<u>Toungoo Situation Update: Thandaunggyi Township, June to</u> <u>August 2017</u>".

Karen Human Rights Group (November 2016), "Toungoo Situation Update: Thandaunggyi Township, November 2015 to February 2016"

The term 'mahout' refers to a person who tends an elephant in South and Southeast Asia.

<sup>&</sup>lt;sup>29</sup> This information was taken from an unpublished report received by KHRG.



People from Shouk Pin Chaung village tract holding a protest to demand the restitution of their lands and the cessation of military activities in the confiscated plantations. [Photo: KHRG]

In addition to breaking down social ties in a rural community, this instance of land confiscation has affected the next generation. "Some children have not been able to continue their education because of the loss of income we have sustained". This highlights the long-lasting effects of land confiscation on local communities, and how this type of abuse paves the way for further violations of their human rights.

### Case Study 2 – Renting my own land: the use of customary land for incomegenerating purposes in Hpapun District

Year: 1993

Location: Meh K'Law village tract, Bu Tho Township, Hpapun District Perpetrator: Tatmadaw Hpapun

MOC Headquarter #1

Land confiscated: around 60 acres

People affected (est): 30

households

Consequences: Loss of income,

livelihood challenges,

displacement.

In 1993, the Tatmadaw confiscated all the community lands in Wai Naung village to build military bases for Light Infantry Battalions (LIB) #340, #341 and #434 (Strategic Operations Command, Hpapun Operations Command Headquarter #1). Several buildings have already been built.

The Tatmadaw Ammunition Platoon based there confiscated more lands from local farmers when they repaired the fence around their camp. The General Engineering

Platoon Officer also developed a brick-making business on the confiscated land to fund the battalions stationed in this military base.<sup>30</sup> Some of the lands were also confiscated for agricultural purposes, a by-product of the Tatmadaw's policy of 'self-reliance' which incentivises battalions to draw on the land, resources and labour of civilian populations.

However, LIB #340, #341, and #434 did not make use of all of the land they had confiscated. In July 2017, Bo Hla Win, the Second Warrant Officer from LIB #340, began leasing parcels of land to farmers from neighbouring villages. A local farmer explained his view of the situation: "Tatmadaw soldiers confiscated our land, but they never had enough farming tools to till our soil. They did not really benefit from confiscating our land." Therefore, the Tatmadaw deprived an entire community of their main source of food and income without putting these agricultural lands to use.

He reported that this situation was actually causing some nervousness among the Tatmadaw, which led them to lease the confiscated land: "The soldiers were worried that someone might ask them why nobody is working on these fields. To avoid trouble, they leased the land to local people. They asked us to pay money to them, and give them some of our crops as payment. The Tatmadaw commander told us that if any outsiders or authorities questioned us, we should explain that we are working to help the Tatmadaw farm this land". 32

Although most of the local farmers could not afford to rent confiscated lands, seven of them found themselves in a situation where they had to lease land that they used to own under the local customary land tenure system. One of them explained: "Since we do not have our own land anymore, it is better for us to lease this land rather than being unemployed, no matter whether it is fair or not." The lack of employment opportunities leaves farmers affected by land confiscations in precarious situations.

<sup>&</sup>lt;sup>30</sup> Karen Human Rights Group (December 2014), "<u>Hpapun Situation Update: Bu Tho Township, February to June 2014</u>"

<sup>&</sup>lt;sup>31</sup> This information was taken from an unpublished report received by KHRG.

<sup>&</sup>lt;sup>32</sup> This information was taken from an unpublished report received by KHRG.

"We need to use our own materials and seeds to harvest this land. This year, we need to give 70 baskets of rice to the Tatmadawas payment. If the Tatmadawraises our lease to 100 baskets of rice, we will have trouble feeding our families."





In 2017, the Tatmadaw Hpapun Operation Command Headquarter #1, Battalion #340 confiscated 60 acres of agricultural lands belonging to the local community. The photo on the left shows the fields that were forcefully seized and fenced by Tatmadaw soldiers. The photo on the right shows local farmers tilling the lands they previously owned. They now have to rent these fields from the Tatmadaw. [Photos: KHRG]

#### Case Study 3 – Forced to sign: coerced land transfers in Mergui-Tavoy District

Year: 2001

Location: P'So Oo village, P'Law village tract, Ler Mu Lah Township,

**Mergui-Tavoy District** 

Perpetrator: No #12 Tatmadaw

higher military training

Land confiscated: 687 acres

People affected (est): 49

households

Consequences: Loss of livelihoods, threats to the safety of civilians.

In 2001, the Tatmadaw higher military training school (Ta Ta Ka) #12 confiscated 687 acres of community land in P'So Oo village to build a training camp. P'So Oo village is located in a remote area where indigenous people rely on agriculture for their livelihoods and have no access to government land registration mechanisms.

In 2000, Ta Ta Ka #12 had already confiscated all the lands in Naw Taw, a neighbouring village, displacing this population.

The land confiscation in Naw Taw allegedly involved several instances of human rights abuse, including forced labour, arbitrary taxation and violent threats.<sup>34</sup> From 2000 to 2002, community members from P'So Oo and Naw Taw villages were forced to work three days a week to build military buildings.

 $<sup>^{\</sup>rm 33}$  This information  $% \left( 1\right) =\left( 1\right) ^{\rm 33}$  was taken from an unpublished report received by KHRG.

<sup>&</sup>lt;sup>34</sup> Tanintharyi Friends (2018), "Objecting to past land confiscation in Tanintharyi District" (original source in Karen)

In 2001, 49 farmers from P'So Oo were forced to sign documents transferring their land to the Tatmadaw. The people who refused to sign had to pay 2 million kyat (USD \$1,329.26) per from 2000 to 2006, and 1.6 million kyat (USD \$ 1,063.41) per year from 2006 to 2010, which increased poverty in the community. In 2012, the Tatmadaw ordered local people to cede their lands, saying that they would otherwise burn their plantations. 17 landowners complied. Since then, the Tatmadaw started putting posts on the trees saying: "Military-owned land, do not trespass".35





The Tatmadaw Ta Ta Ka #12 Higher military training unit based in local plantations and set the signage as "military land, do not trespass: trespasser will be sentenced according to the law". [Photos: KHRG1

The Tatmadaw usually spends three months per year in P'So Oo for training purposes, regularly threatening the security of the community. The most recent training was conducted from October to December 2018. A community member reported: "We are afraid of going to our plantations when the Tatmadaw soldiers are training there. They also do not allow us to travel when they are doing military training. We are scared of them."86





The trees planted by local farmers in P'So Oo village now bear signs erected by Tatmadaw soldiers warning villagers not to trespass on confiscated land. Tatmadaw soldiers use this area for military training practices, regularly damaging the plantations of local farmers. [Photos: KHRG]

<sup>35</sup> This information was taken from an unpublished report received by KHRG.

<sup>&</sup>lt;sup>36</sup> This information was taken from an unpublished report received by KHRG.

Community members also fear that they might not be able to go back to their lands, as the Tatmadaw delimitated the confiscated areas with signs. The soldiers even told villagers that they had planted landmines in one area around the plantations.

Some villagers confronted the Tatmadaw, and others took photos and reported the case to the authorities. Villagers also put signs on their lands indicating their name, the size of the plot, the type of crops and how many years they had been working on this plantation. The affected communities also reported this case to then-President Thein Sein, several ministries, the Joint Monitoring Committee (JMC), local authorities and the Karen National Union, but none of them have helped the villagers reclaim their lands so far.

Case Study 4 – Land tenure insecurity in mixed control areas: the MNLA confiscates plantations from farmers with KNU land titles in Dooplaya District

Year: 2004

Location: Bay L'Maing, Tha K'Taing, Aung Tha Ya, P'Ya Kon, Aung Th'Pyay villages, Win Yay Township, Dooplaya District Perpetrator: Mon National Liberation Army Land confiscated: 100< acres

People affected (est): 12

households

Consequences: Loss of livelihoods, threats to the safety of civilians, displacement, inability to reclaim confiscated lands, lack of compensation and reparation.

In 2004, the Mon National Liberation Army (MNLA), led by U Nyan Htun, confiscated more than 100 acres of local people's lands in five villages of Win Yay Township. The MNLA unit involved is based out of Moh Ka Nay village. Most of the confiscated lands were rubber, cashew, betel nuts and rice plantations, but some of the lands were also fallow.

At the end of 2004, MNLA soldiers confiscated the lands of local farmers of both Karen and Mon ethnicities. They told them that the national authorities had granted ownership of these lands to the

MNLA. An affected villager from Bay L'Maing stated: "The MNLA said that they owned this land, so they confiscated them from us. We tried to protect our land and protest, but we were not successful because we do not have weapons. We are powerless civilians; the soldiers intimidated us and confiscated the land." The MNLA developed a rubber plantation on some of the lands, using this cash-crop as a source of income for their armed forces. They also sold some parcels of confiscated land to ethnic Mon villagers. Fearing the presence of soldiers in the area, some farmers have left their villages.

Most of the affected villagers held KNU land titles. The presence of two parallel land registration systems complicates matters for farmers trying to secure their land. Both the KNU and Myanmar government have been proactive in demarcating lands in Southeast Myanmar and issuing land titles. However, both actors fail to recognize one another's land registration systems. This increases the risk of land confiscations in Southeast Myanmar.

.

<sup>&</sup>lt;sup>37</sup> This information was taken from an unpublished report received by KHRG.

Local farmers have reported this land confiscation case to the KNU and Myanmar authorities, but they were not able to get their lands returned to them. They are worried for their future and the future of their children.

A man from Tha K'Taing village told KHRG:

"I had around 35 acres of rubber plantations. I used to feel confident in my future because I had enough land to secure my livelihood. Unfortunately, the MNLA confiscated almost all of our lands. This is a big loss which left me grieving. I have only a small area left. It is now very challenging to support my family, but I have to struggle and find ways to secure my livelihood as long as I am alive." <sup>988</sup>

Harmonising land registration systems in Southeast Myanmar would prevent rural communities from falling prey to military land confiscations.

.

 $<sup>^{\</sup>rm 38}$  This information  $% \frac{1}{2}$  was taken from an unpublished report received by KHRG.

#### Recommendations

KHRG urges all the parties to the Nationwide Ceasefire Agreement to abide by its section 9 and to stop engaging in the forcible confiscation of land from local populations.

KHRG calls on the Myanmar government to halt the implementation of the amended version of the Vacant, Fallow and Virgin Lands Management Law; and to take the necessary measures to speed up the drafting, enactment and implementation of a comprehensive National Land Law. In particular, the government should make sure that:

- Local governments, ethnic armed organisations and relevant civil society organisations are closely involved in the drafting process;
- The future law features provisions and mechanisms that recognise and protect customary land tenure in line with the objectives of the 2016 National Land Use Policy;
- The future law establishes adequate procedures and grievance mechanisms to ensure that victims of land confiscation by armed actors can get their lands back, or at least receive fair compensation;
- The appropriate steps are taken to ensure a nationwide application of the future law in cooperation with local governments and ethnic armed organisations.

### **Overview of Military Land Confiscation Cases**

Location	Year	Perpetrators	Acres	Compensation	Abuses
Mee Chaung Kon	1954	Tatmadaw LIB	264	None	Displacement, loss of
village, Kyaukkyi		#550, #599, #60,			property and income
Township, Nyaunglebin		#351			
District					
T'Nay Hsah (Nabu)	1990	Tatmadaw LIB	200	None	Forced displacement,
Township, Hpa-an		#548			verbal threats
District					
Ka Ma Maung Town	1990s	KNLA-PC	Unknown	None	Verbal threats
Dwe Lo Township,		Commander Saw			
Hpapun District		Nyan Tun			
Aung So Mo village,	1992	Tatmadaw	35	None	Displacement, loss of
K'Pel village tract,					property and income
Kyaukkyi Township,					
Nyaunglebin District					
Aon Taw section, Ka Ma	1993	DKBA, BGF	325	None	Loss of livelihoods
Maung Town, Dwe Lo					
Township, Hpapun					
District					
Meh K'Law village tract,	1993	Tatmadaw Hpapun	60	None	Loss of livelihoods,
Bu Tho Township,		MOC Headquarter			arbitrary taxation
Hpapun District		#1, Battalion #340			
Kya In village,	1996	Tatmadaw Artillery	25 < acres,	None	Damage to land and
Kyainseikgyi Township,		#334	over 700		property, loss of
Dooplaya District			rubber trees		income, migration
Pee T'Hka, Ko See	1997	Tatmadaw	Unknown	None	Displacement,
Kwee, Peh Khee, Htee			(affected four		livelihood challenges,
Oo Oh villages, K'Ser			villages)		damage to land and
Doh Township, Mergui-					property
Tavoy District					
Shouk Pin Chaung	1999	Tatmadaw units	4,000	None	Target practice on
village tract, Htantabin		based in Bu Yin			civilian lands,
Township, Toungoo		Naung Army Camp			damage to property
District					and crops
Leik Tho Town,	2000	Tatmadaw LIB	Unknown	None	Displacement,
Thandaunggyi		#603	(affected one		damage to land and
Township, Toungoo			village)		property
District					
K'Mone Taung and Lwe	2000	Tatmadaw	Unknown	The Tatmadaw	Displacement,
Gyi villages, Pyimana		Battalion #66 and	(affected 51	provide water	damage to land and
Township, Toungoo		#122, #606	households)	to forcibly	property, lack of
District				displaced	compensation,
				villagers	livelihood challenges,
n/o o::	205:				Damage to land
P'So Oo village, P'Law	2001	Tatmadaw higher	687	None	Displacement, verbal
village tract, Ler Mu Lah		military training			threats, forced
Township, Mergui-		unit #12			transfer of land
Tavoy District	2055	5 til 6ti 15ti			5
Plaw Thaw village, Ta	2002	Pyithu Sit and CKB	325	None	Displacement,
Kel village tract,		Company			damage to land and
Tanintharyi Township,					property
Mergui Tavoy District					

Thingan Aung village, K'Ta Kloh village tract, Tanintharyi Township, Mergui-Tavoy District	2002	Tatmadaw Navy Battalion #57	62	None	Displacement, damage to land and property
Bay L'Maing, Tha K'Taing, Aung Tha Ya, P'Ya Kon, Aung Th'Pyay villages, Win Yay Township, Dooplaya District	2004	Mon National Liberation Army	100+	None	Loss of livelihoods, security threats, displacement, inability to reclaim confiscated land, lack of compensation.
Kon Myay Tha Ya village tract, Kyainseikgyi Township, Dooplaya District	2007	Tatmadaw Artillery #334	200	None	Forced transfer of land, damage to crops
Htoh Kaw Ko village, T'Nay Hsah (Nabu) Township, Hpa-an District	2007	KNLA-PC	4,000	No compensation	Damaged lands, verbal threats, disregard local perspective, security threats
Ler Thaw village, Tavoy Hkee village tract, Ler Doh Soh Township, Mergui-Tavoy District	2008	MNLA	30	None	Security threats, damage to land and property
Ta Kon Taing village, Hpapun Township, Hpapun District	2010	Tatmadaw LIB #341	Unknown	None	Verbal threats
Noh Poh villagetract, Kawkareik Township, Dooplaya District	2011	BGF #1022 and Tatmadaw Military Operation OC #12	171	None	Verbal threats
Yay Pu Kyi village, Yay Pu Kyi villagetract, Paingkyon Township, Hpa-an District	2017	BGF #1015	Unknown (affected 11 villagers)	None	Damage to land, lack of compensation, security threats
Section #3, Shwe Ko Ko Town, T'Nay Hsah (Nabu) Township, Hpa- an District	2017	BGF	Unknown (11 parcels of land)	THB 50,000 per acre	Loss of livelihoods, migration, damage to land, security threats
T'Koo Krawvillage, Teh Bu village tract, Hlaingbwe Township, Hpa-an District	N/A	KNLA-PC	Unknown	None	Loss of livelihoods, migration, damage to land, forced labour
Htoh Kaw Koe village, Waw Lay village tract, T'Nay Hsah (Nabu) Township, Hpa-an District	N/A	KNLA-PC Operations (3) Officer Saw Pah Yu	150	None	Lack of compensation
Toungoo City, Toungoo Township, Toungoo District	2018	Tatmadaw LIB #603	Unknown	None	Verbal threats, prohibition to work on confiscated lands